

# **Land Lines**

#### OCTOBER 2014 • VOLUME 26, NUMBER 4

EDITOR Maureen Clarke

PRESIDENT & CEO
George W. McCarthy

CHAIR & CHIEF INVESTMENT OFFICER Kathryn J. Lincoln DESIGN & PRODUCTION David Gerratt www.NonprofitDesign.com

PUBLICATIONS COORDINATOR Susan Pace

The Lincoln Institute of Land Policy is a private operating foundation whose mission is to improve the quality of public debate and decisions in the areas of land policy and land-related taxation in the United States and around the world. The Institute's goals are to integrate theory and practice to better shape land policy and to provide a nonpartisan forum for discussion of the multidisciplinary forces that influence public policy concerning the use, regulation, and taxation of land.

We seek to inform decision making through education, research, demonstration projects, and the dissemination of information through publications, our website, and other media. Our programs bring together scholars, practitioners, public officials, policy advisers, and involved citizens in a collegial learning environment. The Lincoln Institute of Land Policy is an equal opportunity institution.

Land Lines is published quarterly in January, April, July, and October to report on Institute-sponsored programs.

#### **For More Information**

The Lincoln Institute website (www.lincolninst.edu) provides a variety of features that make it easy for users to quickly obtain information on land and tax policy issues and on specific education programs, research, and publications. The e-commerce function permits users to order publications and multimedia products and to register for courses.

To receive Lincoln Institute mailings and email announcements and to download *Land Lines* issues and articles, working papers, policy focus reports, and other materials, go to the website (www.lincolninst.edu) and select "Register." After you have registered, you can log in at any time by entering your email address and password. To update your profile, you must log in and then select register.

Copyright © 2014. All rights reserved.

#### **Lincoln Institute of Land Policy**

113 Brattle Street Cambridge, MA 02138-3400 USA

Tel: 617-661-3016 or 1-800-526-3873 Fax: 617-661-7235 or 1-800-526-3944

Email: mclarke@lincolninst.edu (editorial content) help@lincolninst.edu (information services)

Web: www.lincolninst.edu





### CONTENTS





#### FEATURES

2 Hidden City: Beijing's Subterranean Housing Market ANNETTE M. KIM

More than one million people are living in apartments underground in Beijing. These small, often windowless dwellings are, for many workers, the only affordable housing option near jobs in the city center. The author examines this low-income rental housing submarket.


8 Will a Greenbelt Help to Shrink Detroit's Wasteland?
MARK SKIDMORE

The first installment in a two-part series, this article outlines the fiscal causes and repercussions of Detroit's surplus of vacant, publicly held property, and considers the prospect of reclaiming some parcels as open space.

#### DEPARTMENTS

- 1 Message from the President Redeveloping Our Cities for the Future
- 18 Faculty Profile

  David Vetter on financing infrastructure to
  manage urban population pressure in Brazil
- 20 New Lincoln Institute Book Conservation Catalysts: The Academy as Nature's Agent
- 21 International Symposium on Land Management Systems, Beijing
- 21 Fellowship Programs
- 23 Working Papers
- 25 Lillian Lincoln Howell Remembered



An aerial view of Detroit.

© Alex MacLean/Landslides

## Redeveloping Our Cities for the Future

When I was a scholar at Cambridge University in the 1990s, my now-departed colleague and friend Wynne Godley would drop by on Sundays to take me to visit one of the ubiquitous medieval churches in the villages of East Anglia. Wynne frequently noted that "a church is more a process than a building. It unfolds over centuries and involves generations of families in its construction and maintenance." He had a keen eye for architectural detail and would point out a buttress or belfry that illustrated distinct technical practices, unusual mate-

rials, or both. A single church offered a living, layered record of how successive generations of a community solved the challenge of making and keeping large, enclosed, open spaces for worship feasible and beautiful.

In this way, cities are much like medieval churches. Over time, they illustrate the collaboration of generations of residents, as well as the evolution of economic, technical, and even social tools used to build and maintain them. Rome's marble relics stand testament to ancient values, aesthetics, and building ingenuity, while a modern city thrives around them. Manhattan's iconic skyline, seemingly fixed, is ever in flux, and is now evolving dramatically to respond to 21stcentury demands for sustainability, resilience, mixed-use development, and other concerns.

The boundaries of cities evolve, too, and tell another critically important story. The future of the planet may depend on our capacity to understand that story and to develop the tools and collective will to manage the pattern and progression of urban growth. Shlomo (Solly) Angel documents this trajectory in the Atlas of Urban Expansion (Lincoln Institute of Land Policy, 2012), which uses satellite images collected over decades to track the spatial evolution of 120 cities around the world, from Bamako and Guadalajara to Shanghai and Milan. The last half-century of urban growth has provided a cautionary tale about the seduction of sprawl—a path of least resistance that generates quick profits but unsustainable development. Our ability to manage our ecological footprint and minimize our global impact will be tied inextricably to our ability to plan and construct more dense and efficient human settlements. Given the United Nations' prediction that the global urban population will nearly double



George W. McCarthy

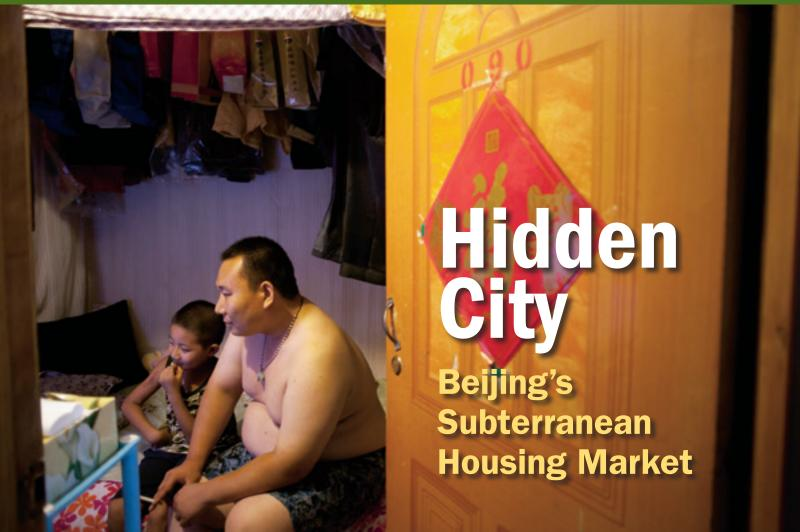
to 6 billion by 2050, the fortunes of the planet will depend on whether we, as a species, adopt a more appropriate development paradigm over this half-century.

As we endeavor to reinvent our urban settlements, we will confront an old foeland that is already improved and developed, but needs to be adapted to new uses. While we are not unfamiliar with this highly contentious process, it is safe to say that we have not yet cracked the code on how to manage it. This issue of Land Lines considers some of the driving needs that will

require creative approaches to redevelopment in different cities and contexts: satisfying the unmet demand for housing that leads millions of workers in Beijing to subterranean habitation; financing infrastructure to manage population pressure in Rio and other Brazilian cities; or repurposing land in the throes of a complete industrial, demographic, and fiscal overhaul in Detroit. These places are quite distinct, but all will face similar challenges as they evolve in the coming decades.

At the Lincoln Institute, we are keenly aware of the need for new ideas and new practices to facilitate sustainable redevelopment of land that is already developed or occupied. Over the next year, we will begin to build an intellectual enterprise around addressing the manifold challenges of urban regeneration—extracting the lessons learned from earlier efforts in the United States and other developed countries since World War II, finding new and creative ways to finance infrastructure that improves the land under the informal settlements that choke cities in developing countries, or rekindling the fiscal health of legacy cities like Detroit by unpacking the causes of insolvency and testing remedies for it.

The medieval churches that I visited during the 1990s offered lessons in stone. These included innovative techniques and materials that permitted medieval architects to defy gravity. Perhaps more importantly, they were monuments to the communal efforts and long-term commitment of the congregations that built and sustained them over centuries. In the end, human survival might hinge on our ability to override similarly the centripetal forces that undermine collective action, and to build and maintain the social structures and policy frameworks to develop and redevelop our cities for mutual and long-term posterity. I



Sim Chi Yin/VII

This property management company employee lives with his wife and son in this 7-square-meter basement room in west Beijing.

Annette M. Kim

oday an estimated one million people are living in subterranean apartments in Beijing, where affordable housing near employment is scarce for the greater city's 23 million inhabitants (Xing 2011). These units are often windowless subdivisions in basements and air raid shelters, and the median size is 9.75 square meters.

In August 2010, Beijing instituted a three-year plan to evacuate tenants from these underground dwellings. Evictions started taking place in 2011, particularly in the innermost urban districts with expensive land values, but demand remains high. In some areas of the city, particularly in the outer districts, conspicuous signs on the street advertise subterranean rentals, and the Internet lists thousands of units below street level as well.

This article draws on the author's analysis of this phenomenon from 2012 to 2013, when online advertising for subterranean apartments was active and growing. These listings contain enough information on individual units—including location, price, size, amenities, and depth below groundto assess the dynamics of this low-income rental housing submarket.

#### **Shortage of Affordable Rental Housing**

Like most Chinese cities, Beijing suffers an acute shortage of affordable rental housing, driven by the massive migration to urban centers (Liu et al. 2013; Xie and Zhou 2012). It also has a vast amount of subterranean space, resulting from a policy dating to 1950 that requires all new buildings to have common basements and air defense shelters. Construction codes specify building guidelines, including the provision of infrastructure such as electricity, water, and sewers. This supply of underground space has grown exponentially amid China's extraordinary building boom in recent decades. Some complexes contain as many as 600 units below street level.

As a means of addressing the housing deficit, official policy for 24 years encouraged the "economic" utilization of this underground space

during peacetime, and residential shelter was one of the sanctioned uses (BMBCAD 1986). But in 2010, Beijing stopped granting new use permits for underground apartments and instituted the aforementioned three-year plan to evacuate residents. Given the number of people involved and the lack of affordable housing alternatives, the process has posed challenges, including landlords who demand compensation for occupancy rights they had purchased when the units were legal.

#### State-Sponsored Housing

Since China transitioned to a private market from a centrally planned economy, wherein the state provided all housing, the real estate sector has grown explosively. Treated primarily as an investment vehicle, new private units are accessible only to those with enough savings to purchase a house with little financing.

Restrictions on land supply are another obstacle to the private provision of shelter. Because the state, which owns all land, is trying to protect fertile farmland, development is prohibited in rural areas on the urban periphery. Nevertheless, informal settlers have rapidly built out that landscape into housing projects. These "urban villages" provide private residences for 5 to 6 million lowincome people who cannot afford to live closer

to the city center, but the government has been trying to remove them by demolition.

The Chinese state provides four types of affordable housing projects, particularly for public employees with lower incomes (see table 1). The earliest types of assistance included the lian zu fang program, which provided rental housing to the poorest families, and jing ji shi yong fang, which provided subsidized homeownership opportunities.

The government launched a program in 2011 to construct more rental housing (gong zu fang) for recent college graduates and skilled workers in key sectors such as the high-tech industry. Given the relative newness of this program, though, the number of affordable rental units is still relatively small. Meanwhile, xian jia fang housing projects are targeted for the displaced. Despite the large number of units constructed for low-income residents over the years, demand far outstrips supply and wait lists are long.

contain as many as 600 units below street level. Roughly 50 percent of the advertised units are one or two stories underground.

Some complexes

#### The Hukou Barrier

Beijing hukou, or household registration permit, is a prerequisite for all four types of affordable housing. A holdover from central planning, hukou entitles households to public services in the



These mall workers are temporarily sharing a tiny, windowless, underground room in Beijing.

Sim Chi Yin/VI

TABLE 1 Comparative Rent Levels of Affordable Housing Programs									
Туре	Lian Zu Fang	Jing Ji Shi Yong Fang	Gong Zu Fang	Xian Jia Fang					
Translation	Low-rent house	Economic affordable house	Public rental housing	Price limit house					
Property Right	Public ownership	Private ownership	Public ownership	Private ownership					
Start Year of Program	2001	2001	2011	2007					
Size in Square Meters	< 50	N/A	< 60	< 90					
RMB per Square Meter	40 Source: www.bjjs.gov	2500~5,000 (Rough estimation) Source: http://m.focus.cn/bj/loupan	20~50 Source: www.bjjs.gov	8000~20,000 (Rough estimation) Source: http://m.focus.cn/bj/loupan					

Source: HU Hai-feng, HU Ji-ya, 2012.

place of residence assigned to them by the government, but restricts receipt of services in other locations. People born into *hukou* of large cities are eligible for better educational, health, and infrastructure services. Unless a state-sponsored employer requests a change of *hukou* for a worker,

those without *hukou* in major cities still face a significant barrier to economic opportunity.

Figure 1 shows the current location of public housing programs for people with Beijing *hukou*. As in other places around the world, affordable housing projects are located in more re-

mote parts of the city, as men-

tioned, where land is less costly
but also less desirable. Also typical
f affordable housing projects, subletting is report-

Proximity to jobs and transportation makes the tradeoff of living underground worthwhile for many lower-income residents of Beijing.

of affordable housing projects, subletting is reportedly widespread, with program recipients collecting rents for their publicly provided apartments.

#### **Analyzing the Underground Market**

Our study took advantage of the detailed listings for underground rentals available at Ganji.com, which were optimal for analysis because the site was well organized, with the greatest number of ads. Using the search term "地下室," or "underground unit," we captured the monthly rent, square meter area, specific location, amenities, and other descriptors of subterranean apartments, such as the depth below ground level. Of the 7,312 ads we collected from October 2012 through September 2013, we culled 3,677 unique listings with complete information. As figure 1 shows, these units

are well distributed throughout the city, reflecting the requirement that all new buildings in Beijing include underground space.

It is important to mention that the ads represent what is likely the higher end of the underground housing market. Landlords who advertise online tend to be better educated, with more resources. The ads themselves usually feature photos, evincing the relatively high quality of the housing. Moreover, the landlords' willingness to advertise suggests that they felt relatively secure about their tenure.

Table 2 provides descriptive statistics for the 3,677 subterranean housing units studied. The median size is 9.75 square meters, slightly smaller than Beijing's 10-square-meter minimum and the overall average housing area per capita (28.8 square meters per person). Even so, the apartments are generally larger than the average worker dormitory housing, which is just 6.2 square meters (Xie and Zhou 2012).

The mean monthly rent of 436 RMB (US\$70) confirms that the apartments are at the higher end of migrant housing. A 2012 government study found that about 48 percent of migrants in Beijing pay less than 300 RMB (US\$48) per month, 27 percent pay 301 to 500 RMB (US\$48–80), and 17 percent pay more than 1,000 RMB (US\$160) (Xie and Zhou 2012). In other words, these underground rental units are generally a higher-valued type of shelter for migrants than the more common worker dormitories and urban village housing.

On average, subterranean units are less than 11 kilometers from the city center, with a standard deviation of 6.2 kilometers, placing them well

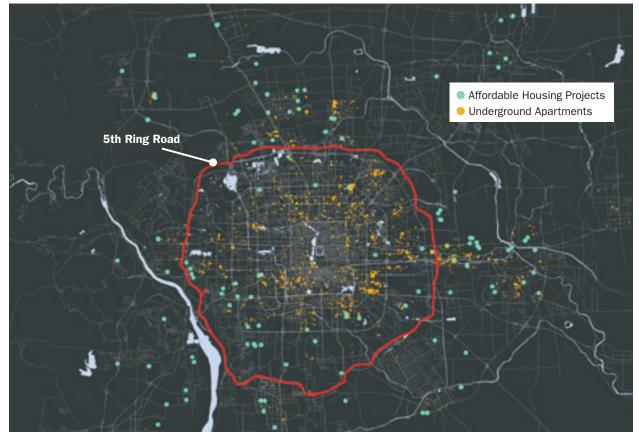
within the 5th Ring Road. With these locational advantages, the apartments offer potentially lower commuting costs and better economic opportunities. Similarly, the average distance to the nearest subway station is a little over 1 kilometer, which is considered within walking distance.

Roughly 50 percent of the advertised units are one or two stories below street level. The other 50 percent are half underground, like so-called "garden apartments" in the United States, with a small window near the ceiling of the room. Our preliminary analysis found that whether a unit was one or two stories below ground did not make any statistical difference in price after holding for other variables. As for amenities, the ads for about one quarter of the units advertised the presence of heating, more than half mentioned Internet connectivity, about one quarter mentioned the presence of surveillance cameras, and less than one eighth mentioned the employment of security guards.

TABLE 2 Descriptive Statistics for Sample Underground Apartments						
Variable	Mean	Standard Deviation				
Monthly Rent (RMB)	436.019	186.963				
Size (sqm)	9.752	2.908				
Distance to Tiananmen (km)	10.781	6.213				
Distance to Nearest Subway Station (km)	1.078	1.285				
Number of Subway Lines Within 800-Meter Radius	0.660	0.689				
No Window	0.525	0.499				
Heating	0.240	0.427				
Gas	0.024	0.153				
Air Conditioning	0.030	0.170				
Internet	0.553	0.497				
Security Guard	0.138	0.345				
Surveillance Camera	0.261	0.439				
Low Season	0.605	0.489				

Source: Author's calculations. Number of observations = 3,677.

FIGURE 1 Distribution of Beijing's Affordable Housing Projects and Underground Housing



Source: Author's calculations.



Source: Author's calculations.

#### **Analyzing Market Dynamics**

Our study examined whether demand in this unusual subterranean housing submarket is similar to the conventional market above ground. In particular, the disadvantage of living below street level may be large, and this type of housing is generally so small that other standard variables in hedonic price models may be more pronounced or differ in some other way.

Our statistical analysis involved a step-wise progression of fitting test variables to a base model

There have been extraordinary accounts of people living on roofs and in sewer wells, trying to find a way to live in central Beijing.

that includes the variables well established in the literature to be significant. It performed predictably with all the variables significant and in the expected direction. For example, rent increases around 3.3 percent for each square-meter increase in unit size, and 3.6 percent for every one-kilometer decrease in distance to the city center. Transportation access is also significant.

Proximity to a subway station raises rent by 1.8 percent per kilometer; for each subway line station within an 800-meter radius of the unit, the rent increases by 2.8 percent.

Given that our hedonic price model performed like other models with the same major significant variables and in the same direction, the underground housing phenomenon is clearly a market. Its emergence suggests that there is strong demand for rental housing—especially among lower-income households—that neither the formal market nor public housing programs are satisfying. This is obvious, given that hukou policies do not allow

migrants to apply for public housing programs and that even lower-income Beijingers with hukou have been known to live underground.

Our analysis suggests that the highest priority for the lower-income, often migrant population in Beijing is proximity to jobs and transportation. The central location of these units makes the tradeoff of living underground worthwhile. Moreover, the comparison with public housing rents in table 1 indicates that while costs per square meter might be higher, the total rent for underground units is much lower (Hu and Hu 2012). The underground market is thus meeting the demand of people with incomes below the levels targeted by affordable housing programs.

#### **Conclusions**

Subterranean living is a sizable phenomenon in Beijing. Thousands of advertisements for underground apartments exist on the Internet, and that number was still growing in 2013 despite evictions. But the size of this submarket does not mean it should be incorporated into public policy.

There have been extraordinary accounts of people living on roofs and in sewer wells, trying to find a way to live in central Beijing. Reliance on underground housing is often just another desperate measure that the urban poor resort to in order to live and work in urban areas where they lack hukou and therefore cannot access services.

How much can a society minimize living space to make urban locations affordable? This question will become even more pressing as densities in Asian megacities exceed levels of acceptable human decency, forcing policymakers and designers to think more creatively about urban reforms. While underground units are in fact more spacious than dormitories for workers or students. China's extraordinary economic development has raised its citizens' aspirations and expectations for better housing conditions.

Given the fact that most of the renters are single or couples without children, and tenure is temporary, lasting no more than several years, housing policy should consider the need for lifecycle housing for people just starting out in this expensive city, or for those requiring temporary stays for health care, education, and other needs. I

Join the conversation by commenting at www. lincolninst.edu/news-events/at-lincoln-house-blog



**ANNETTE M. KIM**, Ph.D., is associate professor at the Sol Price School of Public Policy at the University of Southern California. She is also the director of SLAB, the newly formed spatial analysis laboratory at Price that advances the visualization of the social sciences for public service through teaching, research, and public engagement. Contact: annettek@usc.edu

#### REFERENCES

BMBCAD (Beijing Municipal Bureau of Civil Air Defense). May 15, 1986. "关于改变结合民用建筑修建防空地下室规 定的通知》的实施细则" (Changes to the Implementation Rules on Constructing Air Defense Shelters by Combining with Civil Buildings).

Hu, Hai-feng and Ji-ya Hu. 2012. "Overall Evaluation and Future Development Planning of Beijing Affordable Housing System During the Eleventh Five-Year Plan." Beijing Social Science 1: 7-14.

Liu, Xiang, Maojun Wang, Jiabin Cai, and Mengchen He. 2013. "An Analysis on the Spatial Structure of Non-Native Permanent Population of Beijing Metropolitan Area in 2000-2010." Urban Development Studies 20(10): 86-93.

Xie, Xinmei and Le Zhou. 2012. "Study on Housing Demands of Migrant Workers in Key Industries in Beijing." Paper read at China Urban Planning Annual Conference Proceedings, Beijing.

Xing, Fan. 2011. "北京清理地下空间提速 百万北漂可能无处寄居" (Beijing to Clean Up Underground Space Speed One Million North Drift May Have Nowhere to Sojourn). Beijing Times, January 14. http://news. qq.com/a/20110114/000529.htm

Friends from their hometown in Hebei Province, this business journalist and online editor are saving money by sharing a basement apartment with a small window in west Beijing.

# Will a Greenbelt Help to **Shrink Detroit's Wasteland?**

Mark Skidmore

By 2010, the average

price of a residential

to about \$7,000 from

\$57,000 in 2006. The

suppress house price

recovery in the coming

tion were to stabilize.

years even if the popula-

current excess would likely

property had plummeted

t is difficult to overstate how ongoing population loss has devastated Detroit. Between 1900 and 1950, when the rise of U.S. automobile manufacturing made the city one of America's premier industrial and cultural centers, the population spiked from 300,000 to 1.85 million. Beginning in 1950, however, it began to fall. And its decline has been continuous to the present day,

> plummeting to just 700,000 in 2010, at a rate of descent nearly as swift as the rate of ascent in the first half of the 20th century.

Despite Detroit's decadeslong effort to keep pace with

population loss by removing dilapidated housing stock, roughly a quarter of its 380,000 parcels are now abandoned, managed by the city or other public entities. As of July 2014, 114,000 properties have been razed, and 80,000 more are considered blighted (Austen 2014).

While the downtown is recovering and the suburbs remain vital, the "unfathomable

dissolution of [the] built landscape" in vast areas of the city may shock the unsuspecting visitor (Austen 2014).

The first installment in a two-part series, this article considers the fiscal causes and repercussions of Detroit's surplus of housing and vacant property: from the extent and location of abandoned homes and lots throughout Detroit to the downward spiral of house price declines leading to overassessment, property tax delinquency, and foreclosures; the public acquisition of that property; the pattern

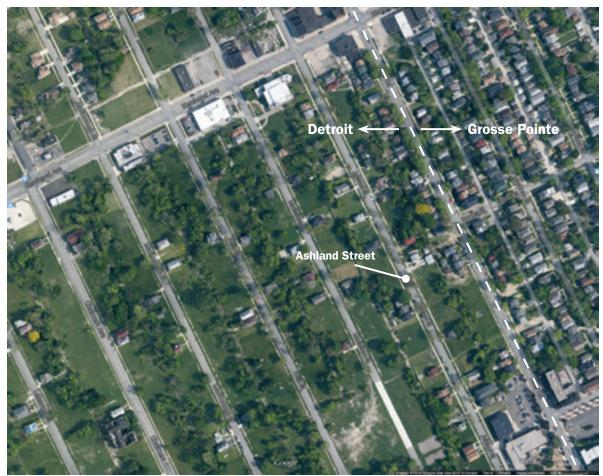
potential ways to reconcile the remaining number of people with the amount of vacant and publicly held property. These measures range from targeting densely populated neighborhoods for redevelopment to establishing a greenbelt and reclaiming vacant parcels for public use as parks, forests, industrial buffers, retention ponds, and other open space (Austen 2014).

#### **Factors Behind the Fall**

The reasons for Detroit's demise are numerous and perhaps too familiar. Federally subsidized transportation infrastructure, such as the Interstate highway system, facilitated rapid suburbanization, which was further enabled by permissive development codes. Racial tension, global economic forces, and corruption corroded what remained of the city proper. In the early stages of the malaise, higherincome residents, most of them Caucasian, left for the suburbs in search of a better quality of life, as shown in table 1. By 1990, the African-American population had peaked as well and began to drop in the first decade of the 21st century. Beginning in the 1960s, Michigan auto manufacturing began its long, precipitous decline, disproportionately impacting Detroit and Flint. The loss of wellpaying middle-class jobs further harmed the urban demographic and economic base, as households sought new employment opportunities elsewhere. Rising crime rates and continued erosion of public services induced another wave of exits.

Table 1 illustrates this downturn in the city's demographic and economic conditions from 1950 through 2010. By 2012, according to government sources, median household income was just \$25,000, less than half of the national median income. Poverty and unemployment rates were 38 and 27.5 percent, respectively. The labor force participation rate was 54 percent (compared to 63 percent nationwide), and for every 6.35 employed

8 LINCOLN INSTITUTE OF LAND POLICY • Land Lines • OCTOBER 2014



One block from the stark divide between Detroit and its affluent neighbor Grosse Pointe, Ashland Street (below) is lined with vacant lots and moldering, abandoned homes.



© Google Street View data: Detroit

TABLE1 Socioeconomic Trends in Detroit, 1950–2010									
	1950	1960	1970	1980	1990	2000	2010		
Population	1,849,568	1,670,144	1,541,063	1,203,368	1,037,974	951,270	713,777		
Percent African-American	16.2%	29.8%	42.9%	63.1%	74.9%	82.2%	82.7%		
Households	501,145	514,837	497,753	424,033	374,057	345,424	271,050		
Employed Detroit Residents	758,784	612,295	361,184	394,707	335,462	331,441	203,893		
Percent Manufacturing	46.0%	37.3%	55.8%	28.7%	20.5%	18.8%	11.4%		
Employed Residents/ Household	1.51	1.19	0.73	0.93	0.90	0.96	0.75		
Unemployment Rate	7.4%	9.9%	7.2%	18.5%	19.7%	13.8%	29.0%		
Jobs in Detroit	N/A	N/A	735,164	562,120	442,490	345,424	347,545		
Median Household Income*	\$31,033	\$52,948	\$55,763	\$36,506	\$25,922	\$37,005	\$28,357		

<sup>\*</sup> Adjusted for inflation, 2010 dollars. Sources: US Bureau of the Census, American Community Survey.

workers, there was one person receiving Social Security Disability benefits (compared to 1 of 12

Fifteen percent of parcels are now empty, and nearly 25 percent of Detroit's land area is now nontaxable, owned and managed by the city or some other public entity.

nationwide). More than 34 percent of the city's population received food stamps, and 81 percent of children in the Detroit Public Schools qualified for the Free and Reduced Lunch Program. Revenue streams became increasingly dependent on external sources, including nonresidents, as discussed in box 1. In 2013, when the city finally succumbed to the weight of accumulating fiscal challenges

and declared bankruptcy, its debt and unfunded liabilities amounted to \$18 billion—or \$68,000 per household, which is about 2.7 times the median household income (Turbeville 2013).

#### **The Failed Housing Market**

The enormous excess supply of housing that accumulated over decades as a result of winnowing demand in Detroit corroded the value of that property. The real estate crisis of 2007–2008 dealt the final blow, resulting in the near-complete breakdown of Detroit's housing market. By 2010, the average price of a residential property had plummeted to about \$7,000 from \$57,000 in 2006 (Hodge et al. 2014a). Detroit's current excess of land and housing would likely suppress real estate

price recovery in the coming years even if the population were to stabilize.

#### Property Tax Delinquency, Abandonment, and Public Acquisition of Property

Tax officials have not recalibrated assessment values to reflect house price declines. The resulting overassessment is as high as 80 percent (Hodge et al. 2014a), contributing to a general unwillingness to pay taxes, according to Alm et al. (2014). Their research also shows that additional factors such as high statutory tax rates and limited services such as public safety worsen this delinquency as well.

In the midst of the real estate crisis, property tax delinquency reached an alarming 50 percent (Alm et al. 2014). Figure 2 (p. 13) shows delinquency rates by neighborhood across the city in 2010. Property tax collection depends on a jurisdiction's ability to impose sanctions for nonpayment of taxes, as noted by Langsdorf (1973). When real estate values collapse, taxing authorities have no workable enforcement mechanism; homeowners' savings from nonpayment of property tax are greater than the value of the house they own and would lose in the instance of foreclosure. Further, proceeds from the sale of low-valued tax-foreclosed property are insufficient to cover back taxes owed and the government costs of initiating foreclosure proceedings.

### **Targeting Nonresidents for Revenue**

etroit's revenue streams have become increasingly dependent on external sources, including nonresidents, as its population and economic base have declined. This shift occurred in part because over time Michigan state legislatures empowered the City of Detroit to use tax-exporting strategies to help shore up weakening fiscal conditions and deal with massive structural changes to the regional economy. While there were periods during which it appeared that Detroit was on the cusp of recovery, various forces prevented "escape velocity."

Today, the City of Detroit relies on the income tax, property tax, casino wagering tax, state revenue sharing, a utility user's tax, federal grants, and various fees and licenses to fund public services. Of these, the casino wagering tax and the city income tax were adopted to bolster fading revenues from more traditional sources.

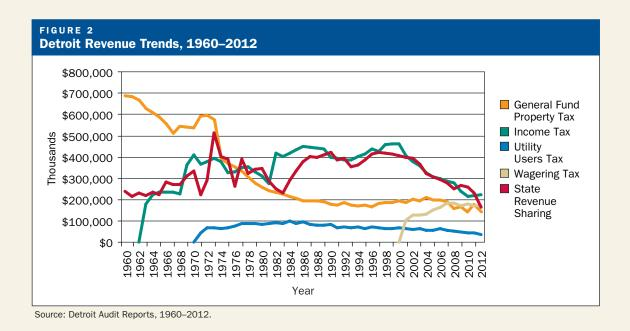
The casino wagering tax, based on gamers' winning receipts, has become particularly important to the City of Detroit over the last decade, as shown in figure 2, which summarizes trends in the city's major revenue sources from 1960 through 2012. The state legislature authorized casino gaming activity and the wagering tax in Detroit in 1996, to help the city address its fiscal challenges. By 2001, casino construction had been completed. The \$180 million in additional annual revenues helped to stave off

financial pressures even as other sources, such as income taxes and state shared revenues, were in decline. Up to 85 percent of gamers at the three major Detroit casinos are nonresidents, according to recent reports and interviews with gaming experts (Miklojcik 2014).

Since 1963, the city income tax has represented Detroit's largest and, for a number of years, fastest-growing revenue source. At the time of adoption, the majority of the income tax was paid by city residents. As Detroit's population has declined, however, the income tax on nonresidents who work in the city has become an increasing share of the city income tax base, composed of wages and salaries earned at a city-based job. The tax rate is 2.4 percent for city residents, whereas nonresidents pay 1.2 percent. While corporations and partnerships also pay an income tax, it is a very small portion of total revenues collected. According to Scorsone and Skidmore (2014), about half of the city income tax revenue in Detroit is paid by nonresidents.

State revenue sharing continues to play a critical role in Detroit's finances, though population loss has diminished even this income source. In Michigan, state government collects a statewide sales tax and then shares a portion of the proceeds with municipal governments. Sales tax revenues are allocated to local governments based on constitutional

CONTINUED ON PAGE 12



OCTOBER 2014 • Land Lines • LINCOLN INSTITUTE OF LAND POLICY 11

### **Targeting Nonresidents for Revenue** (continued)

provisions as well as state statute. The constitutional portion of revenue sharing is based on each jurisdiction's share of the total state population. Given the dwindling number of Detroit residents, this portion of state revenue sharing has been falling for decades. The city experienced significant growth in total revenue sharing funds through the 1970s and 1980s, due to increases in statutory

About half the city income tax revenue in Detroit is paid by nonresidents.

revenue sharing, which is distributed by formulae that have been changed by legislators many times in recent decades. But new changes to the statute

combined with stagnation in the sales tax led to declining growth and eventual decline in revenue sharing for cities across the entire state in the 1990s. As Michigan entered a decade-long recession, this decline continued for most local jurisdictions, including Detroit, through the 2000s.

Some have pointed to revenue sharing reductions as a major source of stress for the City of Detroit, and a major catalyst for the bankruptcy. However, these declines affected all cities that received revenue sharing in Michigan; while cuts to revenue sharing likely influenced the timing of Detroit's bankruptcy, they were not the ultimate cause. Further, it is important to note that revenue sharing for Detroit represents a net positive transfer of funds from the rest of the state to the city. According to the 2007 economic census, retail sales in the City of Detroit were \$3.2 billion, or about 2.9 percent of the \$109 billion in the State of Michigan.

In 2012, total state revenue sharing to all municipalities in Michigan was about \$1 billion, and Detroit's share of the total was \$172 million, or 17.2 percent. Given that Detroit represents just 3 percent of total state retail sales in Michigan, one can conclude that the majority of state revenue sharing that flowed to Detroit originated from retail transactions that occurred outside the city.

As of 2014, the City of Detroit had approximately a \$1 billion General Fund, considerably lower than in 2002 when revenue peaked at \$1.4 billion. A 30 percent drop in revenues over time without a commensurate cut in expenditures led to the Detroit fiscal crisis and the eventual declaration of bankruptcy in 2013. By 2012, Detroit had borrowed more than \$1 billion in an attempt to stave off default and a liquidity crisis (Michigan Department of Treasury 2013).

Widespread failure to pay property taxes and the subsequent abandonment of homes has resulted in the public acquisition of thousands of properties throughout Detroit. Fifteen percent of the parcels within the 139-square-mile city are now empty, and nearly 25 percent of Detroit's land area is now nontaxable, owned and managed by the city or some other public entity (Sands and Skidmore 2014), as illustrated in figure 3.

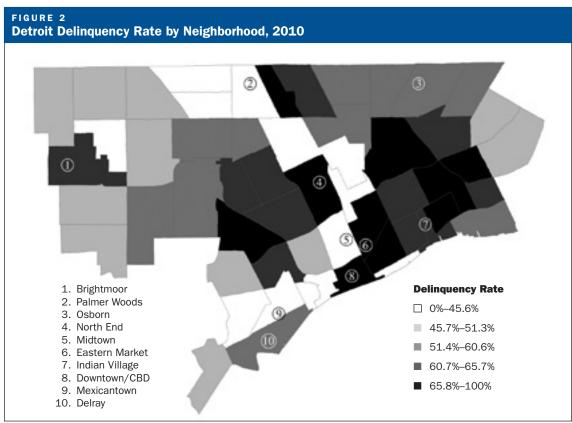
#### The Downward Spiral of Foreclosures

Currently, the number of properties flowing into public hands via tax foreclosure far outpaces the number of publicly held properties being purchased back by private taxpaying owners.

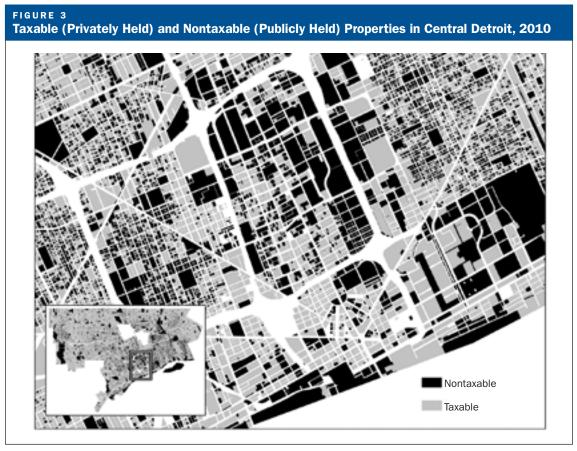
In Michigan, delinquent property taxes are subject to a 4 percent administration fee and 1 percent monthly interest on the delinquent amount computed at a non-compounded rate, beginning in the first month of nonpayment. After one year of delinquency, the city forfeits the property to county government, and the owner becomes subject to an additional 0.5 percent monthly interest charge. During this two-year period, owners may redeem their properties by paying all outstanding taxes and fees.

If property taxes go unpaid for more than two years, the Wayne County Treasurer initiates foreclosure proceedings. After a show cause hearing in the Circuit Court, the County Treasurer publicly auctions the foreclosed parcels. The starting bid equals the unpaid property taxes plus interest and penalties, and the proceeds are distributed proportionately to the taxing jurisdictions. If the property doesn't sell at the first auction, the county lowers the minimum bid to \$500 and holds a second auction. This procedure has led to further tax evasion, as some homeowners elect to ignore their tax bills with the expectation that they will be able to repurchase the parcel for \$500 at the second auction.

Property that doesn't sell at either auction may be transferred to a public body (city or state) or to a state or local land bank, or it may be held for a subsequent auction. County records indicate that 80 percent of the parcels sold to private buyers at auction over the past two years are once again delinquent on taxes (MacDonald 2013). Given that the tax delinquency rate is 67 percent for nonhomestead property owners (Alm et al. 2014), it seems likely that a significant proportion of buyers



Source: City of Detroit Assessor Data, 2010.



Source: City of Detroit Assessor Data, 2010.

at auction are absentee landlords who intend to reduce their operating expenses and increase their net rental income by never paying property taxes.

Property taxes are effectively optional on lowvalued parcels as well. To minimize the backlog of tax-delinquent lots (MacDonald 2013), the county does not foreclose on homeowners who owe less than \$1,600 in taxes and penalties in aggregate, effectively rendering these debts optional.

Expected revenue from the sale of low-valued parcels is insufficient to cover legal expenses associated with tax foreclosure and unpaid property tax balances. The end result is an increasing rate of delinquency and a growing inventory of unwanted property that ends up in the public sector, where it generates no revenue for the city.

#### Where to Go from Here?

Another wave of property tax-related foreclosures is expected in late 2014 and early 2015. What can be done to stabilize the situation?

#### Curbing Property Tax Delinquency

As mentioned, delinquency will abate when tax payers perceive that they receive commensurate returns for their money. Thus, improving the taxservice package by upgrading core services such as public safety will reduce evasion and lateness (Alm et al. 2014). Under the leadership of recently elected Mayor Mike Duggan, city government is taking steps to improve basic public service provision

and put its fiscal house in order. For example, just 35,000 of 88,000 streetlights currently work, so Duggan plans to install 2,400 functioning streetlights per month (Austen 2014). He also increased the number of operating buses from 143 to 190, and improved snow plowing during the particularly harsh winter.

Lowering tax rates would modestly reduce delinquency as well (Alm et al. 2014). Roughly double the regional average, Detroit tax rates are at the state's maximum of 67 mills and 85 mills per assessed value for homestead and non-homestead properties, respectively. While a reduction would improve the competitive position of the city relative to other communities in the region, currently there is no discussion of reducing property tax rates.

Aligning assessed values more closely with actual market conditions will also reduce delinquency. Mayor Duggan recently promised to lower assessments by 5 to 20 percent across the city to reconcile them with state guidelines. However, Duggan's promised reductions are just a small fraction of the 80 percent cut needed to bring assesment to market levels, according to Hodge et al. (2014a).


#### Removing Land from the Market

In the absence of robust demand for land, which seems unlikely in the near future, the excess must be removed from the market for a period of time

**Motor City relics: The** parking garage that was once the majestic Michigan Theatre, and rubble that was once the Packard Automotive Plant.



© Daniel Lobo



in order for real estate value to improve broadly across the city. Given that public entities now hold so much property, it is within the power of government authorities to credibly remove it from the market. Without this type of policy action, the possibility that these parcels could be quickly transferred to the private sector serves to hamper price recovery.

Currently, public lands are held by many public entities. Authorities from the City of Detroit, Wayne County, and state government are working to consolidate these parcels under a single entity that can manage them more effectively. Detroit Future City (2010) details the extent of the fragmented ownership of public lands:

Public land in Detroit is held by many separate agencies, including city, county, and state agencies, as well as autonomous or quasi-governmental entities such as the Detroit Public Schools, the Detroit Housing Commission, and the Detroit Economic Growth Corporation. Few other cities have such fragmented holding of their public land inventory. There is no consistency

of policy, procedure, or mission among these agencies, while many are hamstrung by burdensome legal requirements and complex procedures. The Department of Planning and Development controls the largest number of properties, yet its ability to do strategic disposition is constrained

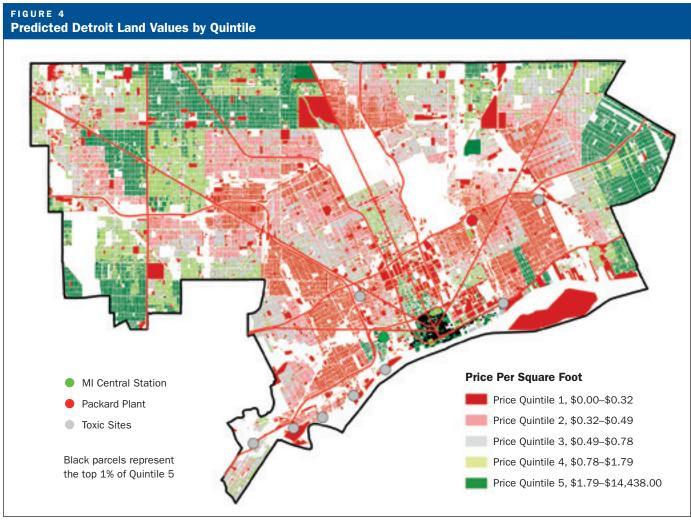
by procedural obstacles, including the need to obtain City Council approval for all transactions, however small and insignificant from a citywide perspective.

While this consolidation process is necessary, it is not sufficient. Financial resources are required to remove blight and implement land use plans. City leaders are focused mainly on strategies to return these parcels to private ownership. If they can stimulate greater interest in Detroit property, this approach might be viable.

As of July 2014, 114,000 properties in Detroit have been razed.

Alex MacLean/Landslides

The six national forests in Minnesota, Wisconsin, and Michigan have origins in the mass land abandonment of the Depression Era, as state and federal authorities pieced together a patchwork of adjacent lands purchased from counties eager to sell off their tax-forfeited property.



Source: City of Detroit Assessor data, 2010.

Note: Hodge et al. (2014b), use data on 3,788 vacant land parcels that were sold over the 2006-2010 period to estimate the pattern of land values. These recently sold properties are about 4.6 percent of the 81,326 vacant residential and commercial parcels in the city. The coefficients generated from this regression analysis were then used to generate predicted land values for nearly all of the 380,000 parcels in the city.

> Indeed, opportunities for private ownership are emerging in the central business district (CBD).

A federal, state, and local government partnership to reclaim these properties could help stabilize the land market and generate a revenue stream for the city.

Daniel Gilbert, founder of Quicken Loans, has moved his headquarters to downtown Detroit and invested \$1.3 billion in city real estate (Forbes 2014). And downtown renewal has led to substantial rental price increases (Christie 2014).

Land values are very high in the CBD, as depicted in figure 4 by the black parcels,

which represent the very highest land values on the map. Detroit's land value gradient is very steep,

however. While several areas within the donut around the CBD have retained some worth, land values plunge rapidly as distance from the CBD increases, though they rise again near the city's border, probably because amenities such as shopping are available in the nearby suburbs.

Given the weak demand outside the CBD, it may be more effective to determine which publicly held properties should return to private taxpaying parties, which properties should be taken off the market for a decade or two, with the option of returning land to the market should conditions change, and which should be permanently removed from the market.

The 2012 master plan, as outlined by Detroit Future City, calls for the reclamation of land for

parks, forests, industrial buffers, greenways, retention ponds, community gardens, and even campgrounds (Austen 2014). Full implementation of this ambitious proposal requires significant financial resources. But consider how state and federal authorities intervened in the last major episode of mass tax foreclosure. During the Great Depression, many homesteaders on marginal agricultural lands in Michigan, Minnesota, and Wisconsin were unable to pay their property taxes, and this default resulted in a mass wave of tax delinquency, foreclosure, abandonment, and eventual forfeiture. In these states, county governments frequently became the owners of thousands of acres, much of which was eventually sold to the state and federal governments. The six national forests in Minnesota, Wisconsin, and Michigan, as well as the region's numerous state forests, all have origins in this mass land abandonment of the Depression Era, as state and federal authorities pieced together a patchwork of adjacent lands purchased from counties eager to sell off their tax-forfeited property.

Today, state and federal authorities have no taste for a Detroit "bailout." But history suggests that state and federal governments could help Detroit regain fiscal viability by purchasing patchworks of unwanted parcels, making payments in lieu of taxes, as is typical for other publicly owned lands, and then using the land for the benefit of the general public. Potential uses are mapped out in the aforementioned city master plan which the second installment of this series will explore. A federal, state, and local government partnership to reclaim these properties could help stabilize the land market and generate a revenue stream for the city and the other overlying taxing jurisdictions (including the state government via the state education tax). Property value recovery in combination with downtown reinvestment, continued efforts to improve Detroit's tax-service package and remove blight, and long-run investment in Detroit's human and social capital are essential elements of a sustainable Detroit recovery.

#### ABOUT THE AUTHOR

MARK SKIDMORE is professor of economics at Michigan State University, where he holds the Morris Chair in State and Local Government Finance and Policy, with joint appointments in the Department of Agricultural, Food and Resource Economics and the Department of Economics. Contact: mskidmor@anr.msu.edu

#### REFERENCES

Alm, J., T. Hodge, G. Sands, and M. Skidmore. 2014. "Detroit Property Tax Delinquency—Social Contract in Crisis." Lincoln Institute of Land Policy Working Paper.

Austen, B. 2014. "The Post-Apocalyptic Detroit." New York Times, July 13. http://nyti.ms/1mFu3Jn

Center for Educational Performance and Information. Accessed in July 2014 from www.michigan.gov/cepi/0,4546,7-113-21423\_30451-,00.html

City of Detroit. 2013. Comprehensive Annual Financial Report. www.detroitmi. gov/Portals/0/docs/finance/CAFR/Final%202012%20Detroit%20Financial %20Statements.pdf

Christie, Les. 2014. "I've Been Priced Out of Downtown Detroit." CNN Money, May 27. http://money.cnn.com/2014/05/27/real\_estate/downtown-detroit/ index.html

Detroit Future City. 2010. Detroit Future City Strategic Framework Book. http://detroitfuturecity.com/framework

Forbes. 2014. "World's Billionaires." www.forbes.com/profile/daniel-gilbert

Hodge, T., D. McMillen, G. Sands, and M. Skidmore. 2014a. "Tax Base Erosion and Inequity from Michigan's Assessment Growth Limit: The Case of Detroit." Lincoln Institute of Land Policy Working Paper.

Hodge, T., G. Sands, and M. Skidmore. 2014b. "The Land Value Gradient in a (Nearly) Collapsed Urban Real Estate Market." Lincoln Institute of Land Policy Working Paper.

Landsdorf, K. 1973. "Urban Decay, Property Tax Delinquency: A Solution in St. Louis." The Urban Lawyer 5: 729-748.

MacDonald, C. 2013. "Half of Detroit Property Owners Don't Pay Taxes." The Detroit News, February 12.

Michigan Department of Treasury. 2013. Supplemental Documentation of the Detroit Financial Review Team. www.michigan.gov/documents/ treasury/Review\_Team\_Report\_Supplemental\_2-19-13\_411866\_7.pdf

Michigan Department of Treasury. 2010. Real Property Tax Forfeiture and Foreclosure. www.michigan.gov/taxes/0,4676,7-238-43535\_ 55601-,00.html

Miklojcik, J. 2014. President of Michigan Consultants. Information shared in personal interview with Eric Scorsone.

National Public Radio. 2014. "Chinese Investors Aren't Snatching up Detroit Property Yet." www.npr.org/2014/03/04/285711091/chineseinvestors-arent-snatching-up-detroit-property-yet

Sands, G. and M. Skidmore. 2014. "Making Ends Meet: Options for Property Tax Reform in Detroit." Forthcoming in Journal of Urban Affairs.

Scorsone, E. and M. Skidmore. 2014. "Blamed for Incompetence and Lack of Foresight and Left to Die." Response to William Tabb's "If Detroit Is Dead Some Things Need to Be Said at the Funeral." Forthcoming in Journal of

Turbeville, W. 2013. "The Detroit Bankruptcy." Demos, November 20. www.demos.org/publication/detroit-bankruptcy



David Vetter (Ph.D., University of California) has worked for more than four decades on urban finance and economics issues in Latin America. He taught and conducted urban research in Brazil for 17 years at the Brazilian Institute of Geography and Statistics (IBGE), the Graduate Engineering Program (COPPE), the Institute of Urban and Regional Planning and Studies (IPPUR), and the Fundação Getúlio Vargas. In 1990, he joined the World Bank, where he developed subnational investment and reform programs for Argentina, Brazil, Chile, and Ecuador. To push for greater private-sector participation in urban financing, he joined Dexia Credit Local in 1998 as vice president and established lending programs in Argentina, Brazil, and Mexico. Since returning to Brazil in 2004, he has worked as a consultant and researcher for various clients, including the Inter-American Development Bank and the Lincoln Institute of Land Policy, where he has been a visiting fellow since July 2014. He recently authored two articles for Land Lines: "Residential Wealth Distribution in Rio de Janeiro" (January 2014) and "Land-Based Financing for Brazil's Municipalities" (October 2011).

# David Vetter

LAND LINES: How did you become involved with the Lincoln Institute?

**DAVID VETTER:** For many years—whether I was doing research, consulting, or working at the World Bank or in the private sector—I quite often found solid information to help me from the Lincoln Institute. More recently, the Institute financed my research on residential wealth and municipal finance in Brazil.

**LAND LINES:** What will you research as a visiting fellow and why?

**DAVID VETTER:** I will focus on strategies for financing urban infrastructure in Brazil. Like other Latin American countries, Brazil continually needs to make substantial investments to keep pace with the rapidly growing number of new households and to reduce the number of them without access to urban infrastructure. From 2000 to 2010, the number of households grew by more than 12 million—an increase nearly 7 times the 1.8 million households in the Boston-Cambridge Metro Area in 2010. Given this demographic pressure, the absolute number of Brazilian households without access to urban infrastructure remained high in 2010, despite sizeable investments over the previous decade. And the deficits of some types of infrastructure actually increased. From 2000 to 2010, for instance, the number of Brazilian urban households without adequate sewage systems rose by nearly 2 million—more than the total number of housing units in Metropolitan Boston in 2010.

Brazil's Ministry of Cities estimated that basic sanitation (potable water, waste water, solid waste, and drainage) would cost more than US\$80 billion just for 2014 to 2018. Highways, street paving, public security, health, and education demand similarly high investments, and the amounts required often greatly exceed existing sources of financing.

**LAND LINES:** How could value captured by these infrastructure investments help to finance them? **DAVID VETTER:** The benefits of infrastructure investments are capitalized into land and building prices. The Lincoln Institute's 2013 forums on Notable Instruments for Urban Intervention showed that many governments in Latin America are effectively using a wide variety of tools to capture value created by their infrastructure investments, as detailed in Martim O. Smolka's comprehensive review of the literature (2013): sale of development rights; betterment levies for street paving, drainage, and other improvements; and public-private partnerships (PPPs) involving value capture, as in the financial structure of Rio's massive port renovation (Porto Maravilha). More efficient collection of the real estate property and transfer taxes help as well.

Value capture can generate positive feedback, creating a virtuous circle that generates additional resources for further investments. For example, the increases in value generated would increase the base for the property tax if real estate assessments were conducted in a timely manner, and the resulting revenue could be used to finance further investment.

**LAND LINES:** To what extent could Brazilian municipalities increase the use of value capture? **DAVID VETTER:** According to economic theory, the value generated by infrastructure investments should roughly equal their cost. Because the supply of infrastructure would seem to be inelastic due to public finance constraints, the market value generated can actually exceed the cost of the investments.

For example, Brazilian municipalities invested more than US\$82 billion in infrastructure and equipment from 2006 to 2010 (about US\$16 billion per year). But in 2010 alone, state and national governments also invested more than US\$50 billion. Capture of even a relatively small percentage of the value created could provide significant resources for investment. For example, the Rio de Janeiro Metropolitan Region is receiving massive infrastructure investments from national, state, and municipal governments, as well as from private sector partners, for various projects including the new Arco Metropolitano beltway and a new Metro line. Some are concessions or PPPs with significant financing at below-market interest rates from the public development banks (BNDES and CAIXA).

**LAND LINES:** What role could value capture play in housing policy?

**DAVID VETTER:** Infrastructure investment creates residential wealth, as its value is capitalized into housing value. Residential structures represent about one third of Brazil's total net fixed capital in the national wealth accounts, as is typical for other countries around the world. Given this importance, we ask in our own work on the Rio de Janeiro Metropolitan Region: What generates residential wealth? How much residential wealth exists? Who holds it? We found that there are winners and losers. For example, the increase in value generated by infrastructure investment increases the residential wealth of homeowners, but it raises prices for renters in the benefitted area and housing cost for homebuyers wishing to locate there.

**LAND LINES:** Would a housing policy focused on generating residential wealth and the equity of its distribution differ from most low-income housing programs?

**DAVID VETTER:** It would be quite different. Most low-income housing programs keep unit costs down by building on low-cost land. Land price is low when it lacks access to employment and basic urban services, so affordable units often end up in these poorly serviced areas. A housing policy focused on residential wealth would emphasize access to employment and basic services, as they are among the key determinants of housing value.

LAND LINES: But isn't this utopian? How could value capture help to increase the residential wealth of lower-income families?

**DAVID VETTER:** The challenge is certainly great. But value capture from higherincome families could allow cross subsidies to lower-income ones, especially renters who wish to locate in the areas benefiting from infrastructure investments.

Let me illustrate. The number of households in the Rio de Janeiro Metropolitan Region increased by more than 600,000 from 2000 to 2010 (that's twice the number of households in Washington, DC, in 2010). As a result, the region's urban infrastructure deficits remain high despite high investments. A recent impact study of metropolitan Rio de Janeiro's

new beltway (Pontual et al. 2011) explored the possibility of developing whole new socially integrated and fully serviced neighborhoods to hold the huge expected increase in the number of households along the beltway. This development could be financed in part by capturing value generated by the massive infrastructure investments planned and being implemented. Part of the value captured from higher-income families could be used to finance lower-income ones.

This impact study analyzed where such neighborhoods might best be located. Which value capture instruments might work best in this case? It is interesting that the private sector is already developing what they describe as "green neighborhoods" in the outlying regions of metropolitan Rio. Does it make sense to plan individual housing projects when such large increases in households are involved?

**LAND LINES:** Would lower-income families be able to pay for infrastructure? **DAVID VETTER:** In Latin America, the eligibility criteria for value capture programs almost always include a test for

capacity to pay. Of course, value capture should only be applied to families who can afford it.

**LAND LINES:** How do you respond to the Brazilian professionals working on urban issues who argue that it is impossible to capture value for legal or cultural reasons?

**DAVID VETTER:** Although Brazil's constitution provides broad powers for value capture, only the largest municipalities, such as São Paulo and Rio de Janeiro, appear to be using them. Other subnational and national governments are doing much less to capture the value of considerable public investments.

This failure is probably due in part to resistance by some who think that value capture is legally impossible. Yet while betterment levies meet with similar resistance, Silva and Pereira (2013) estimate that total revenue from them exceeded US\$300 million among municipalities in the states of São Paulo, Paraná, and Santa Catarina from 2000 to 2010, even though relatively few municipalities employed them. This amount is not very

significant for states of this size, but it does show that betterment levies are feasible

One reason why betterment levies were successful in Paraná and Santa Catarina was that the World Bank and Inter-American Development Bank have required cost recovery in their municipal development projects since the 1980s. This success supports the idea that incentives of a national or state program can encourage use of value capture at the municipal level.

In addition, many cases of value capture seem to go unnoticed. In the City of Rio de Janeiro, for example, the sale of excess land from the existing subway system partly financed the expansion of a whole new line, and developers provide water and sewerage trunk lines as a condition for project approval in a higherincome neighborhood, Barra da Tijuca.

**LAND LINES:** How might national or state government programs encourage greater use of value capture?

**DAVID VETTER:** One way would be to provide access to financing as an incentive for the municipalities that use value capture. Ecuador's development bank (Banco del Estado) uses such access to encourage municipalities to employ betterment levies. Access to financing could be used to provide access to a broader range of value capture instruments, such as the sale of development rights and impact fees, as well as betterment levies.

LAND LINES: How can the Lincoln Institute encourage infrastructure financing through value

**DAVID VETTER:** Lincoln has done an excellent job of generating knowledge about value capture through its research, forums, training program, and publications. The Institute could scale up its excellent work on value capture in the region through more forums and publications, and by directly advising policy makers regarding program design and implementation. I

#### **Conservation Catalysts: The Academy as Nature's Agent**

wenty-first-century conservationists are contending with biodiversity loss on an unprecedented scale, compounded by the interrelated threat of climate change. These global challenges call for first-rate talent, highly sophisticated technology, and advanced financial and organizational tools that can be used across jurisdictional boundaries and professional disciplines. Academic institutions—from colleges and universities to research institutes and field stations—are surprisingly powerful and effective catalysts for integrating all these elements into strategically significant and enduring large landscape conservation initiatives. This edited volume gathers more than a dozen first-hand accounts of the long-term impacts academics are making on the ground, from the University of Nairobi to Harvard. With measurable results, their efforts are protecting wildlife habitat, improving water quality, building sustainable economies, and bettering public amenities around the world now and for centuries to come.

#### **Contents**


#### Part I: Regional Conservation Initiatives

- 1 The Wildlands and Woodlands Initiative of the Harvard Forest, Harvard University David Foster, David Kittredge, Brian Donahue, Kathy Fallon Lambert, Clarisse Hart, and James N. Levitt
- 2 The University of Montana, Missoula: A Campus with an Ecosystem Gary M. Tabor, Matthew McKinney, and Perry Brown
- 3 Research Networks and Large-Landscape Conservation and Restoration: The Case of the Colorado River Delta Karl Flessa

# **Part II: Biodiversity Conservation** at the Landscape Scale

4 Saving the Florida Scrub Ecosystem: Translating Science into Conservation Action

Hilary M. Swain and Patricia A. Martin



Edited by James N. Levitt November 2014/368 pages/ Paper/\$30/ISBN: 978-1-55844-301-3

#### **Ordering Information**

Contact Lincoln Institute at www.lincolninst.edu

- 5 Catalyzing Large Landscape Conservation in Canada's Boreal Systems:
  The BEACONs Project Experience
  Fiona K. A. Schmiegelow, Steven G.
  Cumming, Kimberly A. Lisgo, Shawn J.
  Leroux, and Meg A. Krawchuk
- 6 Working Landscapes and the Western Hemisphere Jaguar Network Joe Figel

# Part III: Sustainable Development and Land Conservation

- 7 The Kenyon College Land Conservation Initiative Douglas L. Givens
- 8 The Quiet Corner Initiative at the Yale School of Forestry & Environmental Studies Mary Tyrrell, Matthew Fried, Mark Ashton, and Richard Campbell
- 9 Alternative Futures Modeling in Maine's Penobscot River Watershed: Forging a Regional Identity for River Restoration Robert J. Lilieholm, Christopher S. Cronan, Michelle L. Johnson, Spencer R. Meyer, and Dave Owen

10 The Mara-Serengeti Ecosystem and Greater Maasailand: Building the Role of Local Leaders, Institutions, and Communities Robin S. Reid, Dickson Kaelo, David K. Nkedianye, Patti Kristjanson, Mohammed Y. Said, Kathleen A. Galvin, and Isabella Gambill

# Part IV: Law, Policy, and Organization

- 11 Law as a Cornerstone of Conservation Policy: United States Law Schools as Conservation Catalysts Federico Cheever and Nancy A. McLaughlin
- 12 A Walk on the Beach: Catalyzing the Conservation of Victoria's Coast Geoff Wescott
- 13 Karukinka: A New Model for Conservation Guillermo Donoso
- 14 Conservation Easements as a Land Conservation Strategy in Trinidad & Tobago Karena Mahung

## Part V: The Contribution of the Humanities

- 15 Colorado College's Large Landscape Conservation Strategy to Save the Colorado River Basin Alex Suber
- 16 Body of Bark

  Caroline Harvey
- 17 The Drowning Fish: Large Landscapes and the Burden of Significance Blair Braverman
- 18 A Letter from Alice Van Evera

#### **ABOUT THE EDITOR**

James N. Levitt is director of the Program on Conservation Innovation at the Harvard Forest, a fellow at the Lincoln Institute of Land Policy, and a senior fellow at Highstead. Email: <a href="mailto:james\_levitt@waverleyresources.com">james\_levitt@waverleyresources.com</a>

### FELLOWSHIP programs

### **International Symposium** on Land Management **Systems**

Beijing, China May 31-June 1, 2014

ore than 100 policy makers, academic scholars, practitioners, and central and local Chinese government officials gathered in Beijing to attend the International Symposium on Land Management Systems from May 31 to June 1, 2014. This symposium was coorganized by the Peking University-Lincoln Institute Center for Urban Development and Land Policy (PLC) and the Development Research Center (DRC) of the State Council. It featured presentations by several international experts on a range of topics including land markets and property rights, farmland preservation, planning and land use control, expropriation, land concession and property taxation, land value capture, and land policy and housing issues.

The experts included Rachelle Alterman of Technion University in Israel; Roy Bahl of Georgia State University; Ku Chung Chuang, Instructor at Department of Real Estate Management, De Lin Institute of Technology, and Department of Finance, Providence University, Taiwan (China); Yu-Hung Hong of MIT, Senior Fellow of the Lincoln Institute and Executive Director of Land Governance Laboratory; Harvey Jacobs of University of Wisconsin, Madison; Barrie Needham of Radboud University Nijmegen in the Netherlands; and Bertrand Renaud, international consultant and president of BRI Associates.

Also in attendance were officials from the Chinese Ministry of Land and Resources and the Development Research Center of the State Council. Three vice-ministerial officers and one national congress member also spoke of their direct experiences with these topics and discussed the current land policy issues in China. Following each topical presentation, the participants engaged in a vivid discussion on the relevant issues. The symposium successfully ended with a request from the participants for the production of a symposium volume, which is currently in progress by the speakers and PLC staff.

#### **Latin America Program Doctoral and Graduate** Student Thesis Candidates, 2014-2015

The Lincoln Institute's Program on Latin America and the Caribbean supports doctoral and masters candidates who are preparing their theses on topics related to urban land policy. The students listed below received thesis support for the 2014-2015 academic year. Applications for thesis support for 2015-2016 will be announced in Spring 2015.

#### Nathveli Yethzi Acuña Castillo

Masters candidate in Urban Economy, Torcuato di Tella University, Buenos Aires, Argentina

Social and economic factors that influence the location of companies in the metropolitan area of Costa Rica (2008 - 2010)

#### Paulina del Pilar Aguirre Bustamante

Masters candidate in Urban Economy, Torcuato di Tella University, Buenos Aires, Argentina

Land prices and land policies in the City of Medellin

#### **Wagner Vinicius Amorim**

Doctoral candidate in Geography, School of Science and Technology, State University of São Paulo (UNESP), São Paulo, Brazil

Real estate production and restructuring of mid-sized cities: The examples of Londrina and Maringá, Paraná state, Brazil

#### Eliana Rosa de Queiroz Barbosa

Doctoral candidate in Architecture and Urbanism, Mackenzie Presbyterian University, São Paulo, Brazil Urban projects: Latin translations

#### **Laura Natalia Brener Maceiras**

Masters candidate in Zoning and Urban Development, University of the Republic, Montevideo, Uruguay

Lessons learned about value capture in Uruguay in the light of the new Zoning and Sustainable Development Law (No 18308)

#### **Juan Carlos Castellanos Puentes**

Masters candidate in Urbanism, National University of Colombia Social habitat production through grassroots housing organizations as a laboratory on building sustainable cities. Case study: Association for Integral Housing (ASOVIVIR), Bosa, Bogota, Colombia

#### Patricia Cezario Silva

Doctoral candidate in Architecture and Urbanism, University of São Paulo,

Barriers to access to land as an impediment to social interest housing production

#### Jonathan Edgardo Cohen

Masters candidate in Urban Economics, Torcuato di Tella University, Buenos Aires,

Modeling the growth of informal settlements in the Buenos Aires Metropolitan Region

#### Nayana Corrêa Bonamichi

Masters candidate in Urban and Regional Planning, Institute for Research and Urban and Regional Planning (IPPUR), State University of Rio de Janeiro, Brazil Cantagalo project: The never-ending return of Hernando de Soto to land regularization policies

#### Maria Vitória Costaldello Ferreira de Almeida

Masters candidate in Human Rights and Democracy, Federal University of Paraná, Brazil

The justice system, collective urban land conflicts and housing rights

#### **Juan Carlos Figueroa Godoy**

Masters candidate in Government and Public Policy, Externado University, Colombia

New forms of land use and alternatives for value capture in urban regeneration projects: Three case studies in Bogota

#### **Beatriz Fleury e Silva**

Doctoral candidate in Architecture and Urbanism, University of São Paulo, Brazil New socio-spatial patterns in the northeast of Paraná state, Brazil: Impacts of the recent real estate production in metropolitan territory

#### Sarah Lúcia Alves França

Doctoral candidate in Architecture and Urbanism, Federal Fluminense University, Rio de Janeiro, Brazil

Capitalist production of urban space and new real estate valuation vectors in Aracaju, Brazil

#### Mariana Sofía Gallo

Masters candidate in Social Sciences and Humanities, Quilmes National University, Argentina

Determinants that explain the difficulty of access to urban land by low-and medium-income sectors: Case study of the City of Neuquén, Argentina

### FELLOWSHIP programs

#### **Ruth Concepción García Fernández**

Doctoral candidate in Design, Autonomous Metropolitan University, Azcopotzalco campus, Mexico

Spatial and social effects of the policy of redensification of the Bando Dos growth restriction instrument in the Escandón neighborhood

#### **Simone Ferreira Gatti**

Doctoral candidate in Urban Planning and the History of Urbanism, University of São Paulo, Brazil

Between permanence and displacement: ZEIS 3 as an instrument for confining the low-income population to central areas

#### **Loraine Mayrim Giraud Herrera**

Doctoral candidate in Sustainable Development, Simón Bolívar University, Caracas, Venezuela

Design of an integrated system of environmental sustainability indicators at the municipal level. Case study from the Municipality of Chacao, state of Miranda, Venezuela

#### Carla Marcela Hermida Palacios

Doctoral candidate in Architecture and Urban Studies, Catholic University of Chile Mobility and urban planning: dialogues and monologues. The case of Cuenca, Ecuador

#### Nicolás Alberto Hinostroza León

Masters candidate in Sciences, National University of Engineering, Peru Effects of rural migration in the urban land market on the southern fringe of the City of Huancayo-Junín, Peru

#### Sergio Andrés Kaminker

Doctoral candidate in Sociology, National University of San Martín, Argentina Migration, urbanization and residential segregation in Puerto Madryn, Chubut, Argentina (1991–2010)

#### **Leticia Lindenburg Lemos**

Masters candidate in Urban and Regional Planning, University of São Paulo, Brazil Non-motorized mobility: A study of the relationship with urban regulations and public policies for land use and management in São Paulo

#### **Mercedes Najman**

Masters candidate in Design and Management of Social Programs, Argentina Analysis of residential and socio-occupational trajectories of Argentina's Federal **Emergency Housing Program beneficiaries** 

#### Zulia Yanzadig Orozco Revnoso

Doctoral candidate in Urbanism, National Autonomous University of Mexico (UNAM) Methodology for analysis of the impact of money laundering on the urban landscape of Cancún and Miami (2010–2015)

#### **María Soledad Oviedo Costales**

Masters candidate in Human Settlements and the Environment, Catholic University of Chile

The historic center of Quito, Ecuador: Changes in residential configuration and land use associated with tourism

#### Alejandra Catalina Palacio

Masters candidate in Urban Economy, Torcuato di Tella University, Buenos Aires,

Incidence of proprietary declarations on land values in buildings in the city of Bogota: Identification of land policy impacts and their link to the tax system

#### Christian María Quintana Hernández

Masters candidate in Valuation Sciences. Autonomous University of Querétaro, Mexico

Relationship between the cadastral and commercial values of urban built lots in the municipality of Querétaro

#### Viviana Andrea Rangel Salamanca

Masters candidate in Government and Public Policy, Externado University, Colombia New forms of land use and alternatives for value capture in urban regeneration projects: Three case studies in Bogota

#### Gabriela Sofía Roca

Doctoral candidate in Architecture and Urbanism, National University of San Juan,

Spatial distribution of population and urban comfort in the Metropolitan Area of San Juan, Argentina: Contribution to the habitat of arid ecosystems

#### Edna Margarita Rodríguez Gaviria

Doctoral candidate in School of Mining, National University of Colombia Methodological design for the analysis of risks due to flooding at the local level with limited information

#### María Angélica Rodríguez Herrera

Masters candidate in Urban Studies, El Colegio de Mexico

Impacts of urban violence on the real estate market: Devaluation of housing in Ciudad Juárez, 2006-2012

#### Ricardo Ramses Sánchez Rev

Masters candidate in Urbanism, National Autonomous University of Mexico (UNAM) Evaluation of public policy in the government of Mexico, D.F.: The system of transfer of urban development potential

#### **Daniel Santos Alves Da Silva**

Doctoral candidate in Human Geography, University of the State of Rio de Janeiro,

The scarcity of metropolitan space and the challenge of social interest housing in the central area of Rio de Janeiro

#### Wilson Levy Braga da Silva Neto

Doctoral candidate in Urban Law, Catholic University of São Paulo, Brazil Interdisciplinary readings on the concept of the right to the city

#### Myriam Suavita Bejarano

Doctoral candidate in Geography, School of Philosophy and Letters, National Autonomous University of Mexico

Social production of space in land invasions: Case study from Cali, Cauca Valley, Colombia

#### Miguel Ángel Vargas Gallego

Masters candidate in Urban Management, Pilot University, Colombia

Tensions and misunderstandings between the informal land market and the production of urban structure in Santiago de Cali, Colombia: Case study of Comuna 13 in the Aguablanca district

#### Andrea Vizzotto

Doctoral candidate in Reginal and Urban Planning, Federal University of Rio Grande do Sul, Brazil

Social management of land valuation through urban value capture. Evolution of the topic in Brazilian legal order through analysis of the Municipality of Porto Alegre's approval and licensing of the Iguatemí shopping center (1983–2014)

#### Natan Waintrub Santibáñez

Masters candidate in Engineering Sciences in Transportation and Logistics, Catholic University of Chile

Willingness to receive incentives for real estate development near subway stations

## working papers

early 900 working papers are currently available on the Lincoln Institute website for free downloading, including the results of Institutesponsored research, course-related materials, and occasional reports or papers cosponsored with other organizations. Some papers by associates affiliated with the Institute's Latin America and China programs are also available in Spanish, Portuguese, or Chinese. The following papers were posted in 2014 on www. lincolninst.edu/pubs.

Afonso, José Roberto Rodrigues, Erika Amorim Araujo e Marcos Antonio Rios da Nóbrega

O Imposto Predial e Territorial Urbano (IPTU) no Brasil: Um Diagnóstico sobre o Grau de Aproveitamento do Imposto como Fonte de Financiamento Local

Ahlfeldt, Gabriel M. and Daniel P. McMillen

**New Estimates of the Elasticity** of Substitution between Land and Capital

Albouy, David and Gabriel Ehrlich Metropolitan Land Values and **Housing Productivity** 

Allenby, Jeffrey and Joel Dunn **Developing a Web-Based Prioritization Tool for the Lower** Susquehanna River

Almy, Richard

A Global Compendium and Meta-**Analysis of Property Tax Systems** 

Arriagada Luco, Camilo

Regeneración focalizada en integración social de vecindarios formales de pobres en grandes ciudades chilenas

Aulestia, Diego y Vanessa Rodríguez Incentivos para el cobro de Contribución Especial de Mejoras y el financiamiento de la infraestructura pública en Ecuador

Berry, Alison

Getting Right-of-Way **Right: Landowner Compensation** for Electric Power Transmission Rights-of-Way

Berry, Alison

**Policies Affecting Renewable Energy Generation on State Trust** Lands in the Intermountain West

Boarnet, Marlon G., Doug Houston, and Steven Spears

The Exposition Light Rail Line Study: "Before-After" Opening **Travel Impacts and New Resident** Sample Preliminary Analysis

Borrero Ochoa, Oscar Contribución de valorización o mejoras en Colombia. Análisis de la experiencia colombiana

Calderón Cockburn, Julio Lessons from the Ground **Up: Approaches to Squatter Settlements** 

Calderón Cockburn, Julio with the collaboration of Jesús Quispe Affordable Housing Policies and **Urban Land Markets in Peru** 

Celemín, Juan Pablo y María Laura Zulaica

Escenarios de aumento del nivel del mar y la costa de Mar del Plata: Evaluación de impactos socioeconómicos y medidas de mitigación

Chernick, Howard and Andrew Reschovsky

**Comparing Central City Finances Using Fiscally Standardized Cities** 

Chernick, Howard and Andrew Reschovsky

The Fiscal Health of U.S. Cities

Cheung, Ron, Chris Cunningham, and Rachel Meltzer

**Do Homeowners Associations** Mitigate or Aggravate Negative **Spillovers from Neighboring Homeowner Distress?** 

Cohen, Jeffrey P., Cletus C. Coughlin, David A. Lopez, and John M. Clapp **Estimation of Airport** Infrastructure Capitalization for Land Value Capture Purposes: An Analysis of Denver and Atlanta

Cousins, Fiona, Adam Friedberg, and Chris Brosz

**Technological Changes Enabling** a Shift Toward a Distributed, **Decentralized and Diverse Model** of Energy Generation and Distribution

Culp, Susan

**Improving Collaboration Between** State Trust Land Managers and **Large Landscape Conservation Practitioners** 

Duarte, Juan Ignacio y Luis Baer Recuperación de plusvalías a través de la contribución por mejoras en Trenque Lauquen, Provincia de Buenos Aires-Argentina

Fine, James, Brad Copithorne, Michael Roos, Ruiwen Lee, Jessica Feingold, Elizabeth Stein, and Sandra Shorenstein **On-Bill Repayment: Repaying** Clean Energy Investments on **Utility Bills** 

Fischel, William A.

Fiscal Zoning and Economists' Views of the Property Tax

Frojmovic, Michel, Jennifer Graeff, and Asad Mohammed

Planning and the Climate Change in the Caribbean

Hawley, Zackary B. and Jonathan C. Rork

**Competition and Property Tax Limit Overrides: Revisiting** Massachusetts' Proposition 21/2

Hickey, Robert, Lisa Sturtevant, and Emily Thaden

**Achieving Lasting Affordability** through Inclusionary Housing

Jacobs, Harvey M.

**Conservation Easements in** the U.S. and Abroad: Reflections and Views toward the Future

Janches, Flavio, Hayley Henderson, and Leslie MacColman

**Urban Risk and Climate Change** Adaptation in the Reconquista River Basin of Argentina

## working papers

Johnson, Laura A.

An Open Field: Emerging **Opportunities for a Global Private Land Conservation Movement** 

Kansal, Tushar and Patrick Field **Approaches to Local Regulation** of Shale Gas Development

Koch, Jacob, Luis Antonio Lindau e Carlos David Nassi

Transporte nas Favelas do Rio de Janeiro

Lai, Shih-Kung and Haoying Han Effects of Plans on Urban **Development in Beijing:** Do They Contain Growth?

Langley, Adam H.

**Local Government Finances During** and After the Great Recession

Marlow, Josef and Stephen Aldrich Determinants of Change in the **Intermountain West** 

McCluskey, William J., David J. Tretton, and Caireen M. McCluskey

The Rating of Crown Property in the UK: The Issues Past and **Present** 

Michaelson, Juliette

**Defining an Engagement Strategy** to Create and Implement the Fourth Regional Plan in the New York-New Jersey-Connecticut Region

Molina, Oswaldo

Loss of Plot Formality Through **Unregistered Transactions: Evidence from a Natural Experiment in Peru** 

Monkkonen, Paavo

**Public Housing and Unemployment** in Postindustrial Hong Kong

Nyhus, Philip J.

**Students as Catalysts for Large Landscape Conservation** 

Pereira, Gislene com a colaboração de Alexandre Pedrozo, Artur Coelho, Jussara Maria Silva, Elena Brandenburg, Rubens Soffiatti, Cíntia Fernandes, Tomás Moreira e Gisela Leonelli

Recuperação de Mais Valias Urbanas por meio de Contribuição de Melhoria: O Caso do Paraná, Brasil, entre os Anos 2000 e 2010

Roberts, Eric J.

**Exploratory Scenario Planning:** Lessons Learned in the Field

Rodríguez, Daniel A. y Erik Vergel. Con apoyo de William Fernando Camargo Triana.

Desarrollo urbano orientado a los sistemas de transporte público masivo tipo BRT (Bus Rapid Transit) en Quito y Bogotá

Rodriguez, Daniel A. and Erik Vergel with support from William Fernando Camargo Triana

**BRT-Oriented Development** in Quito and Bogotá

Rolnik, Raquel y Paula Freire Santoro Zonas Especiais de Interesse Social (ZEIS) em Cidades Brasileiras: Trajetória Recente de Implementação de um Instrumento de Política Fundiária

Sanders, Arie, Denisse McLean y Alexandra Manueles

Evaluación del efecto del uso del suelo sobre la sensibilidad al cambio climático en la zona de la costa norte de Honduras

Schneidman, Nicole

**Planning for Conservation Priorities Across Community** Values: An Evaluation of the **Conservation Priority Setting** Methodology as Developed by Perlman and Western Lands and Communities

Schwab, Robert M. and Wallace E. Oates The Window Tax: A Case Study in **Excess Burden** 

Shen, Xiaofang and Fan Tu **Dealing with "Small Property** Rights" in China's Land Market **Development: What Can China Learn from Its Past Reforms** and the World Experience?

Sonstelie, Jon California's Parcel Tax

Stein, Peter

The Global Reach of Land Trust **Organizations** 

Thaden, Emily and Jeffrey S. Lowe Resident and Community Engagement in Community Land Trusts

Uzon, Néia

Transferência do Direito de Construir: A Experiência de Porto Alegre, Brasil

Vetter, David M., Kaizô I. Beltrão, and Rosa M. R. Massena Residential Wealth and Its Distribution in the Rio de Janeiro Metropolitan Region

Wang, Ya Ping and Yanglin Wang China's Urbanization from Below: Village Led Land and Property Development

Webster, Douglas, Jianming Cai, and Larissa Muller

A First Glance at China's 2010 Census: Urbanization and Regional **Dynamics** 

Webster, Douglas, Jianming Cai, Ting Wen, and Larissa Muller

**Urban Systems / Regional Development Policy Implication:** China's 2010 Census

Weigel, Stephanie, Cameron Ellis, and Brent Brock

**Integrating Scenario Planning Tools** with Wildlife Planning Tools: Informing Land Use Planning in a Rural Desert Landscape via the Morongo **Basin Alternative Futures Project** 

Yang, Zhou

The Effects of the Two-Rate Property Tax: What Can We Learn from the Pennsylvania Experience?

Yi, Chengdong and Youqin Huang "Ying Bao Jin Bao"?: An Empirical **Evaluation of the Cheap Rental** Housing System in Beijing, China

Yi, Chengdong, Youqing Huang, and Chuan Zhang

Should Beijing Control the Influx of Migrants? A Labor Market Analysis Using the 2010 Census

Zabel, Jeffrey

A Three-Part Literature Review: Proposition 21/2 Overrides, the Efficiency of Public Goods Provision, and the Capitalization of Unfunded Pension Obligations

# Lillian Lincoln Howell

1921-2014



The Lincoln Institute honors the memory of Lillian Lincoln Howell (1921–2014), who served on the boards of both the Lincoln Foundation, from its founding in 1946, and the Lincoln Institute of Land Policy, from 1974 until she became an emerita member in 2006. Lillian was 93 when she passed away on August 31, 2014, in Hillsborough, CA. She is survived by her son, Lincoln, his wife, Barbara, and their daughter, Alisha.

Lillian's work attested to the ideals she learned from her father, John C. Lincoln, who created the Lincoln Foundation to promote the work of Henry George, as expressed in his book *Progress and Poverty* (1879). A 1943 graduate of Pomona College, where she studied science and philosophy, Lillian maintained a lifelong interest in the workings of the human mind. In 1976, as owner of the Lincoln Broadcasting Company, she became the first woman to develop a television station in a top-ten market when she founded San Francisco's KTSF to serve the Bay Area's Asian-American community. One of the nation's first multiethnic stations, KTSF today offers news and entertainment programming in 12 languages, reaching an audience of about 1.4 million viewers.

"Lillian's objective for the television station was to serve the underserved, which was illustrative of her nature. She wanted to help others but in a way that did not spoil them," says David C. Lincoln, Lillian's brother and a board member of the Lincoln Institute.



113 Brattle Street Cambridge, MA 02138-3400 USA

RETURN SERVICE REQUESTED

Non-Profit Org.
U.S. Postage
PAID
Boston, MA
Permit No. 57852

# Land Lines

# **2014–2015 Program**

The Lincoln Institute's annual Program for 2014–2015 presents a comprehensive overview of the Institute's mission and its diverse programs. It includes department descriptions; courses, seminars, conferences, and online education programs; research, demonstration, and evaluation projects; publications and multimedia products; web-based resources and tools; and lists of fellows and faculty.

The complete Program is posted on the Lincoln Institute website for free downloading. To request a print copy, contact *help@lincolninst.edu*.

